

## Level 2 Strategic Flood Risk Assessment

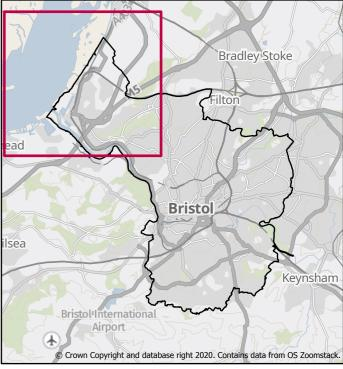
Land safeguarded from development that is required for current and future flood management

- Land safeguarded from development

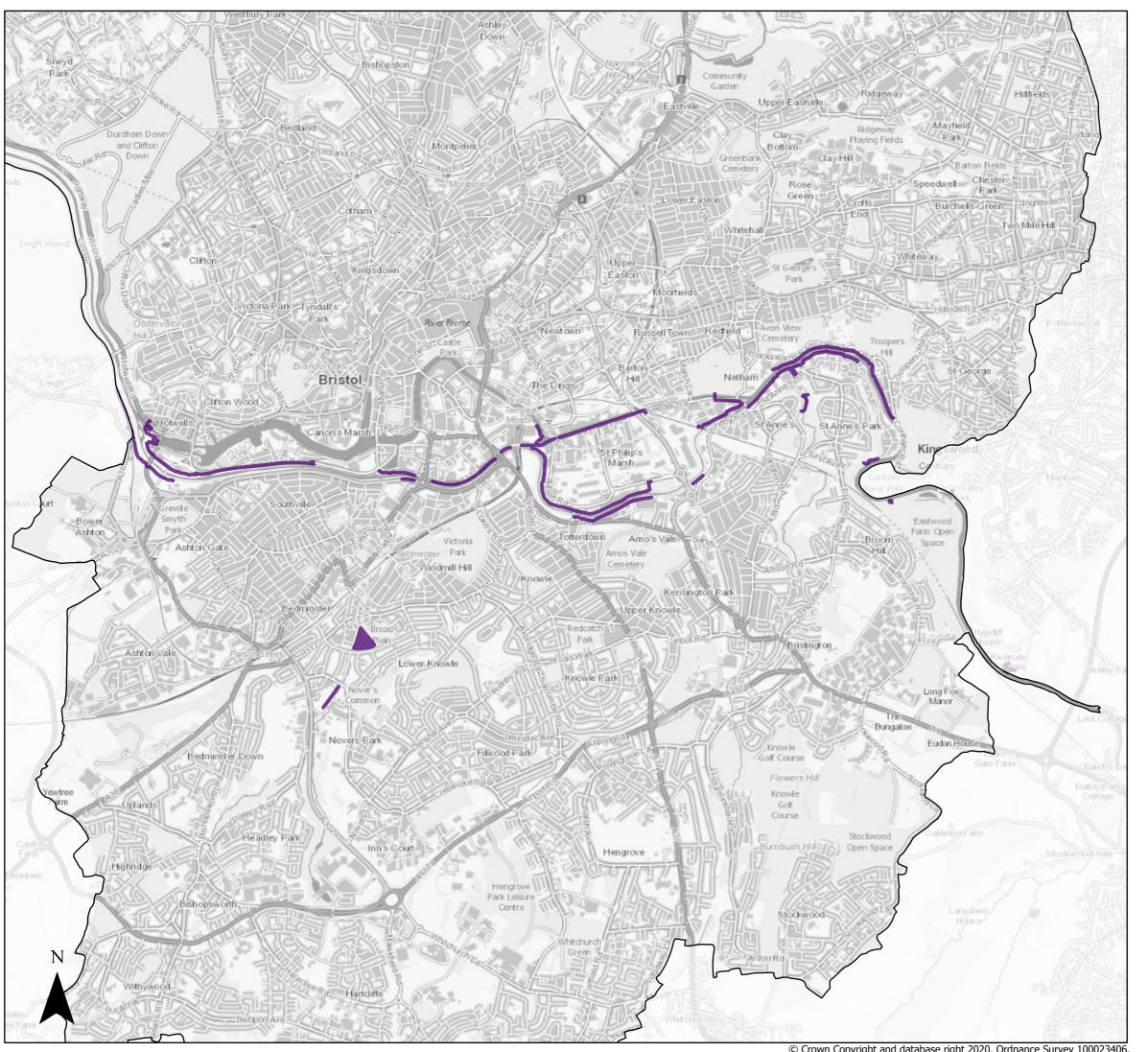
  Bristol City Boundary
- Scale @ A3: 1:30,000

  Kilometers
  0 0.5 1 2

Page 1 of 2



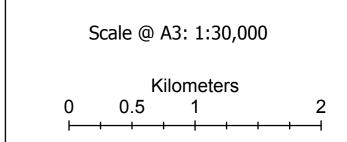
Created by the Flood Risk Team 19/05/2021



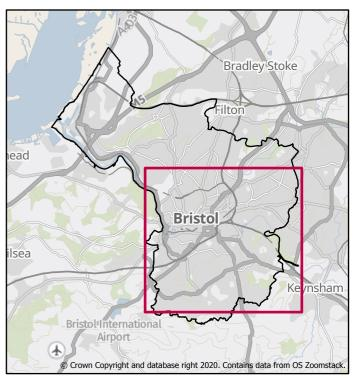
## Level 2 Strategic Flood Risk Assessment

Land safeguarded from development that is required for current and future flood management

Land safeguarded from development ☐ Bristol City Boundary



Page 2 of 2



Created by the Flood Risk Team 19/05/2021

© Crown Copyright and database right 2020. Ordnance Survey 100023406.